



A few words about COWI

COWI Group

- Approx. 6200 employees
- 101 offices worldwide
- 5 regions
- International business lines within:
 - Major bridges
 - Marine structures
 - Tunnels
 - Airports
 - Mapping

COWI Norway

- Approx. 1100 employees
- 24 offices
- 4 divisions
- Market leader within:
 - Major transportation projects
 - Hospitals
 - Sustainable planning
 - Environment



• LANDSCAPE ARCHITECTURE

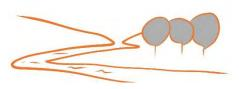
The modern landscape architect, from a personal view

• PROJECT EXAMPLES

Leveraged with model-based deliveries

FUTURE CHALLENGES

COWI




LANDSCAPE ARCHITECTURE





Landscape architects

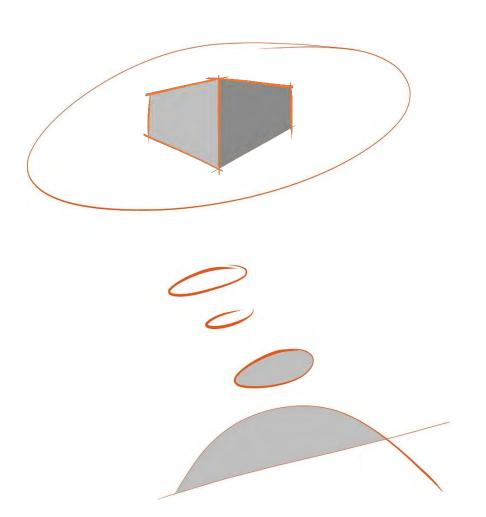
- how do they think?





Engineers

- how do they think?






Landscape architects

- what do they learn in school?



Engineers

- what do they learn school?





In teams...


- how did we traditionally work?





In teams...

- how do we work today?






The modern landscape architect...

...has gotten the same role outdoors as the architect has indoors

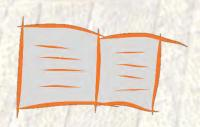


How did we get there?

- Standards
- Tools
- Methods







Standards


Norwegian standards

 Based on national proposals, European (CEN) and International (ISO) standards

BIM standards

- Norwegian government building agency (Statsbygg)
- Norwegian Public Roads Administration
- Norwegian National Rail Administration

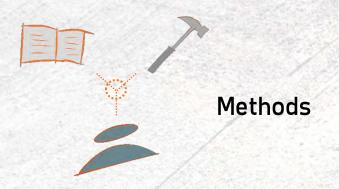












A good method is leveraged by using standards and the right tools, combined with optimal workflows and trained personell.

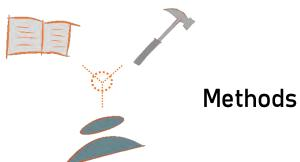
BIM


· combining geometric models and information in the same model is key

Model collaboration

 to get the full benefit of BIM all disciplines must actively use the model for model enhancement, collaboration and quality checks







COWI



PROJECT EXAMPLES





Olav Vs street, Klingenberg street and Haakon VIIs street

Client: Oslo Municipality

Challenges:

- Street renewal project in the city centre of Oslo
- Complex infrastructure under ground lack of accuracy in data
- Drawing based deliveries

Solution:

- Demanded a model-based delivery
- Based on the BIM standard of the Norwegian Public Roads Administration





Olav Vs street, Klingenberg street and Haakon VIIs street

Tools:

- Autodesk AutoCAD Civil 3D
- Novapoint 18.20
- Autodesk Navisworks
- Lumion



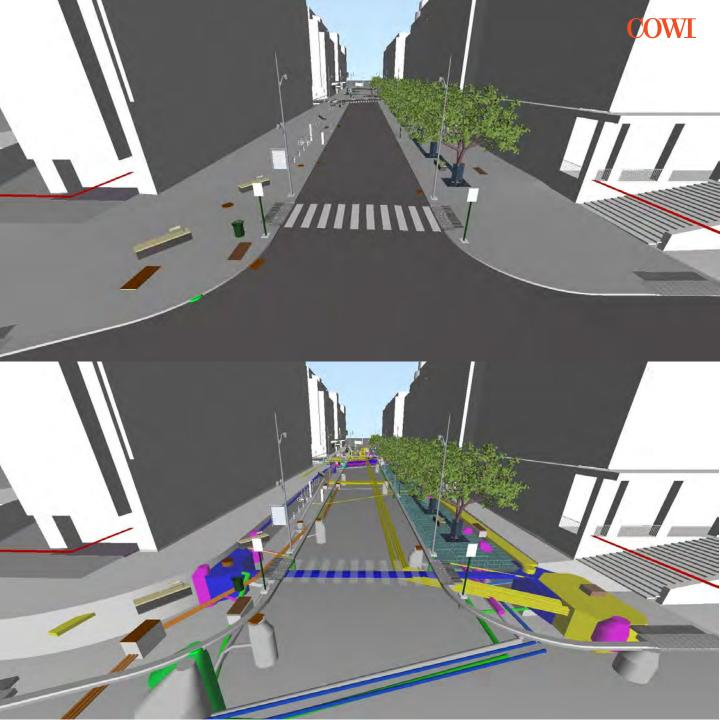




Olav Vs street, Klingenberg street and Haakon VIIs street

Benefits:

- Good communication with the customer
- Clash detection and quality checks
- Great coordination tool for the project manager
- Easy understandable for the contractor







E16 Nybakk - Slomarka

Client: National Public Roads Administration

Challenges:

- The biggest design contract given to a team within Norwegian infrastructure projects
- 60 persons in the team 6 subconsultants
- 32 km highway design
- Crossing 3 municipalities and 2 counties

Solution:

- Common and easily understandable tools for the whole design team
- Model server "one single point of truth"
- Based on the BIM standard of the customer






E16 Nybakk - Slomarka

Tools:

- Autodesk Infraworks 360
- Autodesk AutoCAD Civil 3D
- Novapoint 19.20
- Quadri Model Server
- Infraworks 360 Cloud Solution









E16 Nybakk - Slomarka

Benefits:

- Connected 3D and GIS in one tool
- Worked with BIM models from day 1
- Easy to visualize and evaluate consequences
- Good model management and quality checks



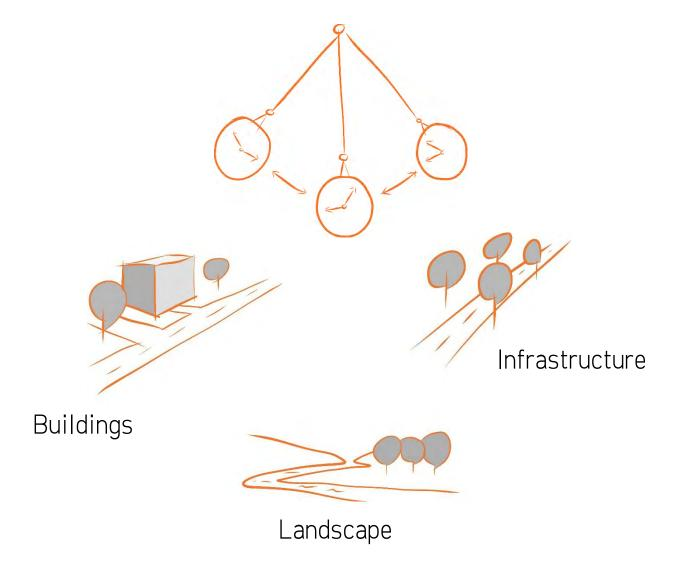




FUTURE CHALLENGES



Different workflows





Standardize

Landscape architects take a big part in early planning phases and often borrow objects from other disciplines to transfer them back in the design phase - we need to get more focus on what's ours...

The motivation is:

Standard objects = Better tools



Better tools = More effective processes



More effective processes = More time to create the good designs ...or save money

The rise of BIM within landscape architecture

2009: The master's thesis of a landscape architect

A specialist group with participants from various design offices and consultants was formed - with links to the Norwegian Landscape Architects Association

2010 - 2012: With great interest and on voluntarily basis the group tried to influence buildingSMART Norway and the Building and Construction Network (BAnettverket) in their work for better collaboration



2012: Information model for landscape architects

Pilot project for the Norwegian governmental building agency (Statsbygg) investigating the possibility of standardizing the objects used by landscape architects

- Maps different kinds of standards used in the building and construction industry in Norway, as well as European and International standards
- Suggests to establish a common feature catalogue for the different landscape objects
 with examples on how to proceed
- Looks at the different exchange formats which is used by the industry and suggests different development step
- The project is placed at: www.underland.no





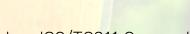
2014: SOSI for Landscape architecture

A standardization project run by the National Mapping Authority and the Building and Construction Network (BA-nettverket), with voluntary support from approx. 25 different companies.

 Main focus is to establish a new feature catalogue for Landscape architecture, based on the SOSI standard.

SOSI = Samordnet Opplegg for Stedfestet Informasjon

Joint System for Localized Information



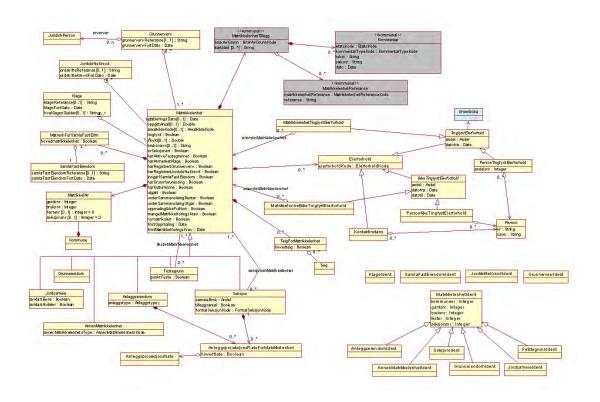
Based on ISO/TC211 Geographical Information

 The project is based on the work from 2012 - Information model for Landscape architects



2014: SOSI for Landscape architecture

 Will create a UML model which can be translated into different open exchange formats - as GML and IFC





2054: Smart Cities?



The World Economic Forum estimates that we will have to build the same urban capacity (housing, infrastructure and facilities) in the next 40 years that we have built over the past 4,000 years.

To get there we need to be coordinated - and standardize as we proceed...



Questions?

mase@cowi.no